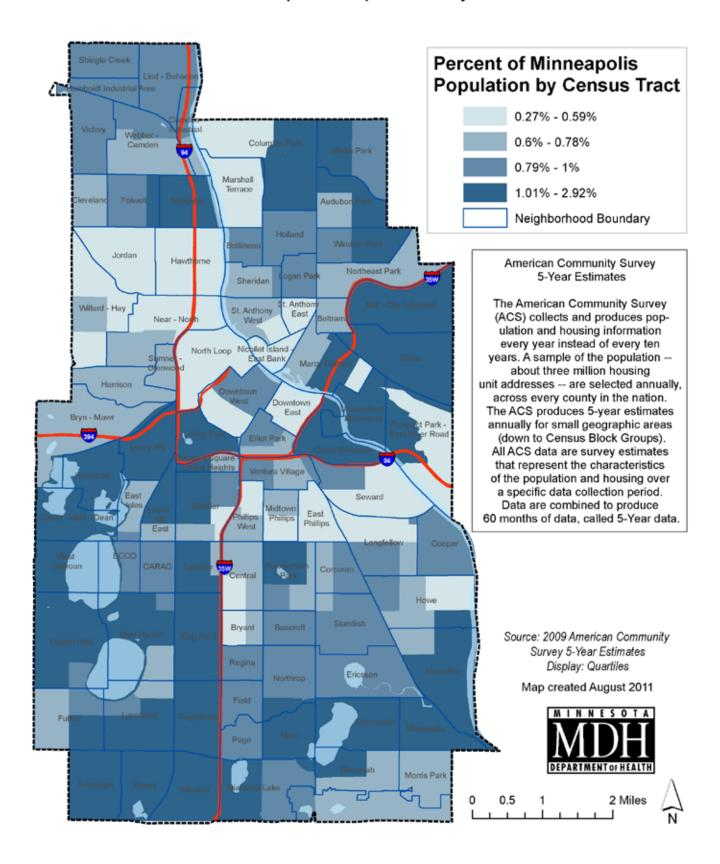
Appendix H: Minneapolis Case Study Maps

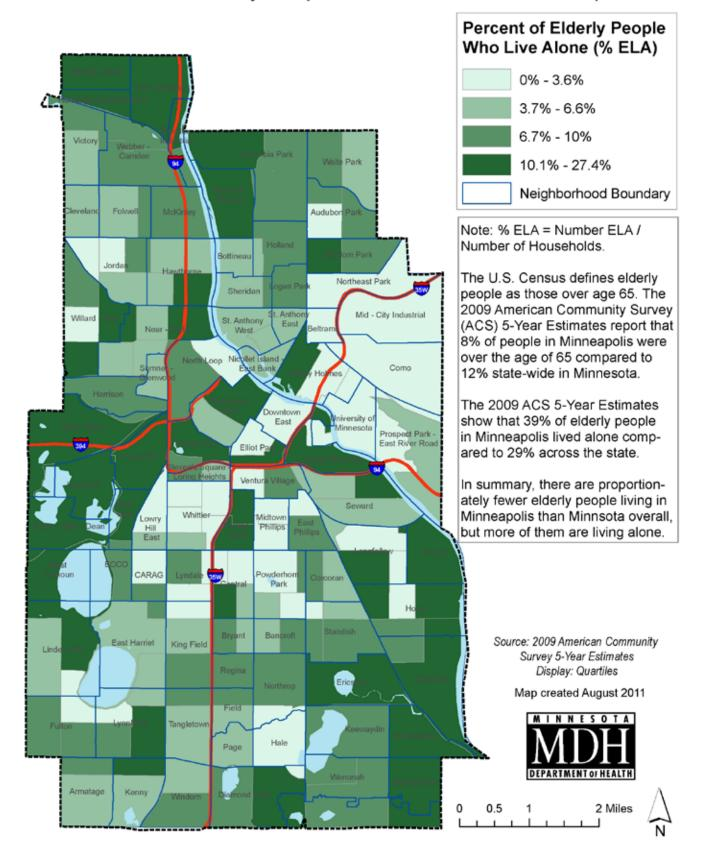
- Percent of population by census tract
- Percent of elderly living alone (ELA) by census tract
- Percent of population who live below the poverty line (BPL) by census tract
- Percent ELA overlaid by air conditioned residential buildings
- Percent BPL overlaid by air conditioned residential buildings
- Percent children (less than 5 years old) BPL overlaid by air conditioned residential buildings
- Percent ELA overlaid by public air conditioned spaces
- Percent BPL overlaid by public air conditioned spaces
- Percent children (less than 5 years old) BPL overlaid by public air conditioned spaces
- Percent ELA overlaid by special residential facilities
- Child/Day care centers
- Multi-unit residential buildings
- Land cover percent impervious surface

Percent of Minneapolis Population by Census Tract

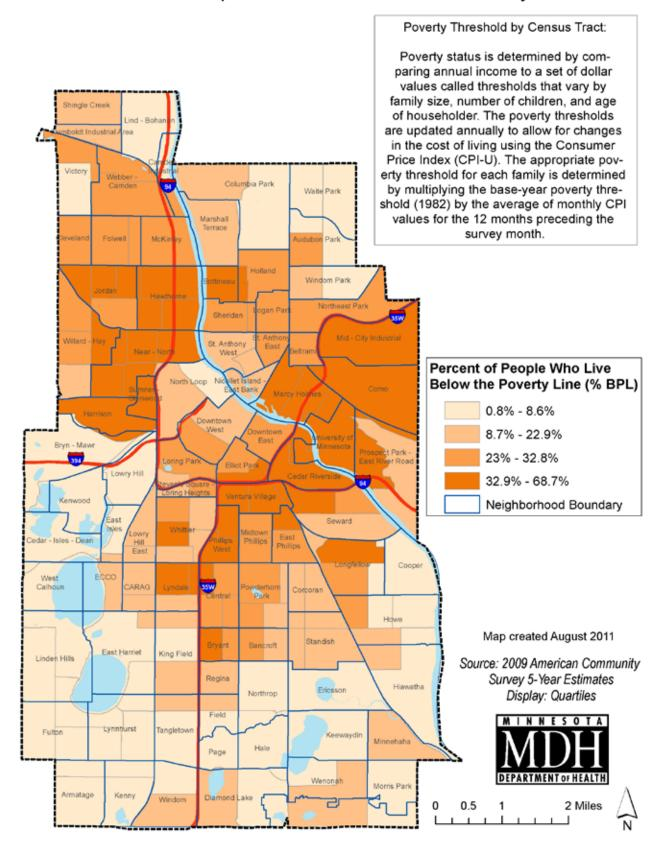


H-2 Extreme Heat Toolkit

The Percent of Elderly People Who Live Alone in Minneapolis

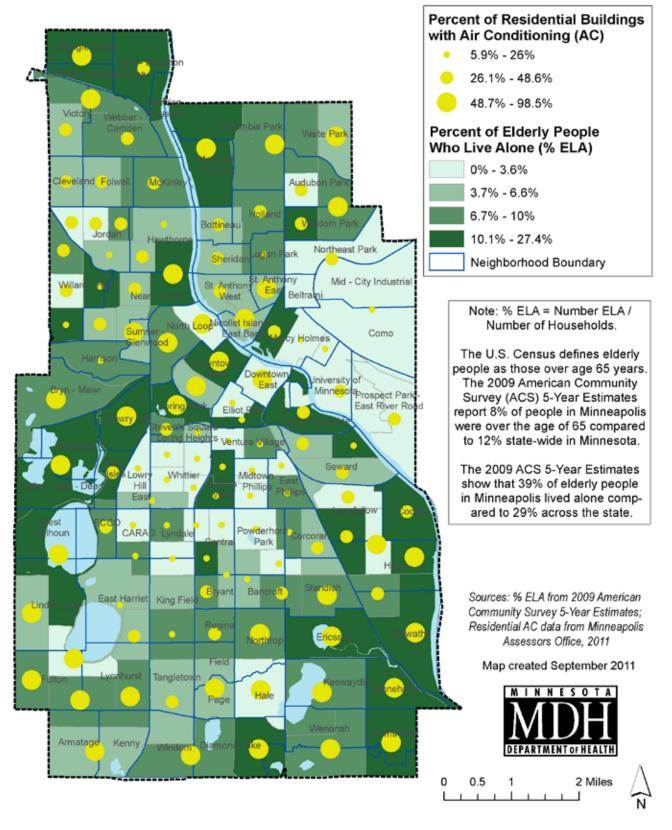


Percent of People Who Live Below the Poverty Line

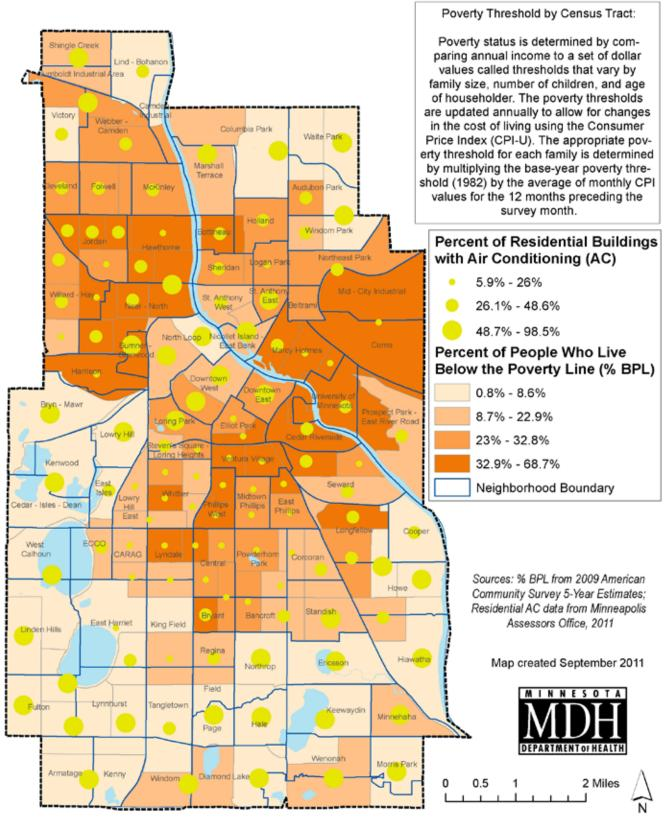


H-4 Extreme Heat Toolkit

Air Conditioned Residential Buildings & Percent of Elderly People Who Live Alone in Minneapolis

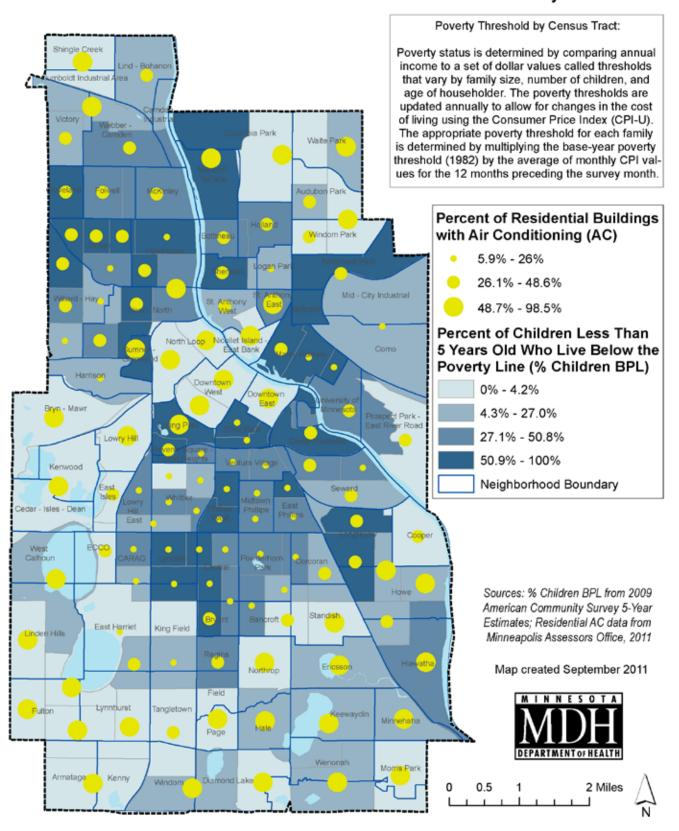


Air Conditioned Residential Buildings & Percent of People Who Live Below the Poverty Line

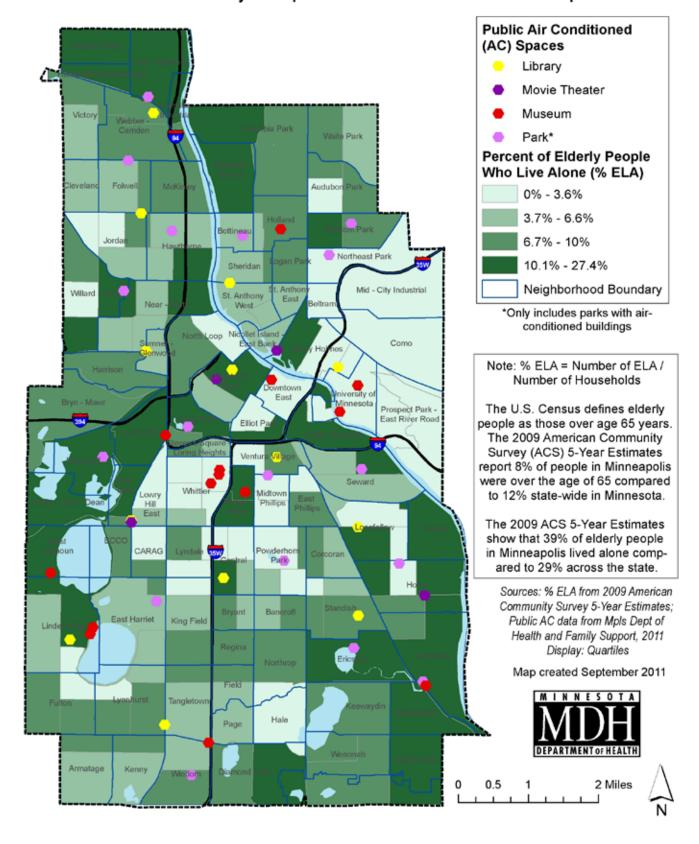


H-6 Extreme Heat Toolkit

Air Conditioned Residential Buildings & Percent of Children Less Than 5 Years Old Who Live Below the Poverty Line

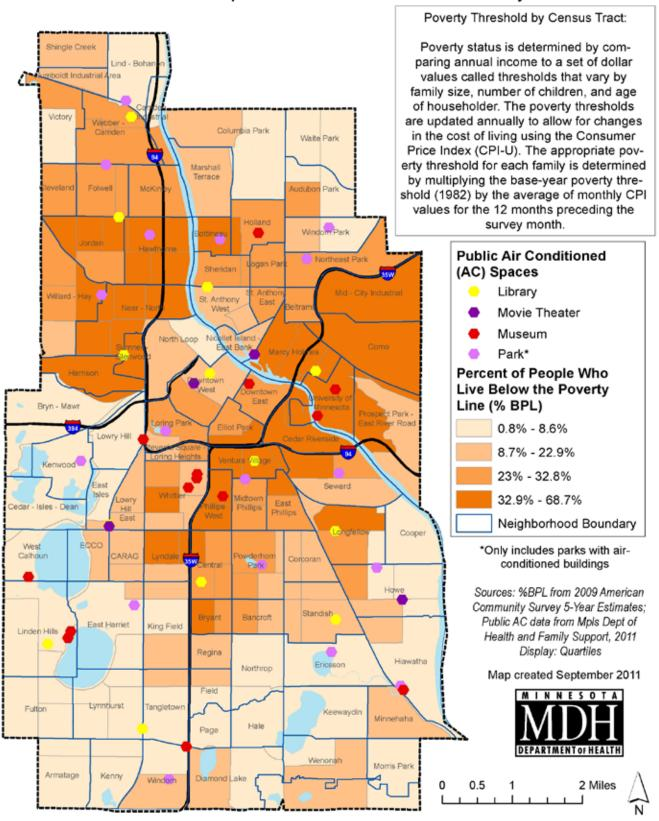


Public Air Conditioned Spaces & Percent of Elderly People Who Live Alone in Minneapolis

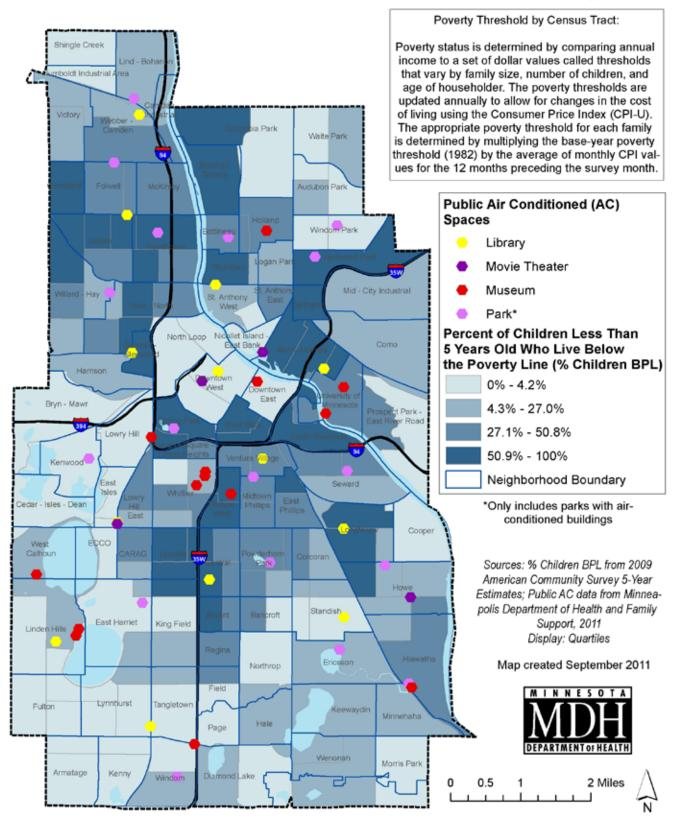


H-8 Extreme Heat Toolkit

Public Air Conditioned Spaces & Percent of People Who Live Below the Poverty Line

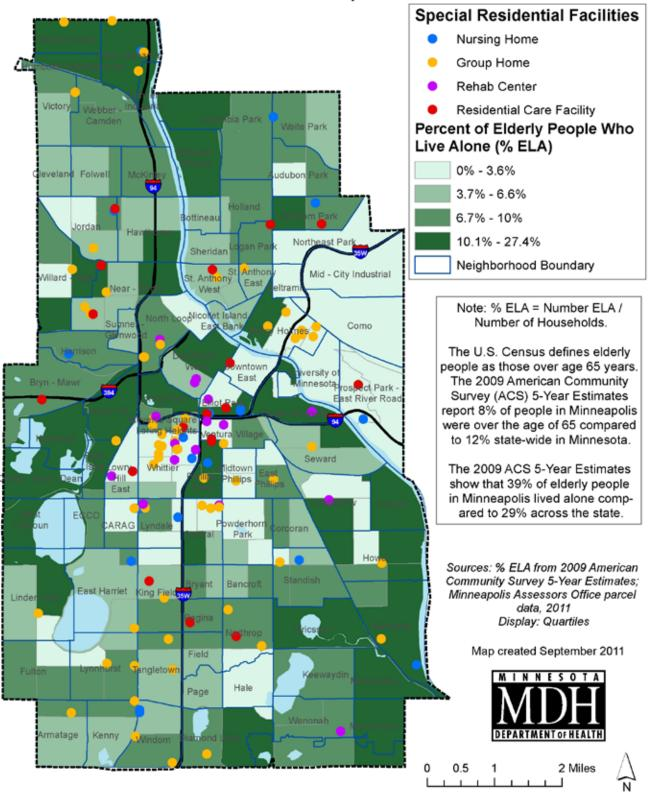


Public Air Conditioned Spaces & Percent of Children Less Than 5 Years Old Who Live Below the Poverty Line

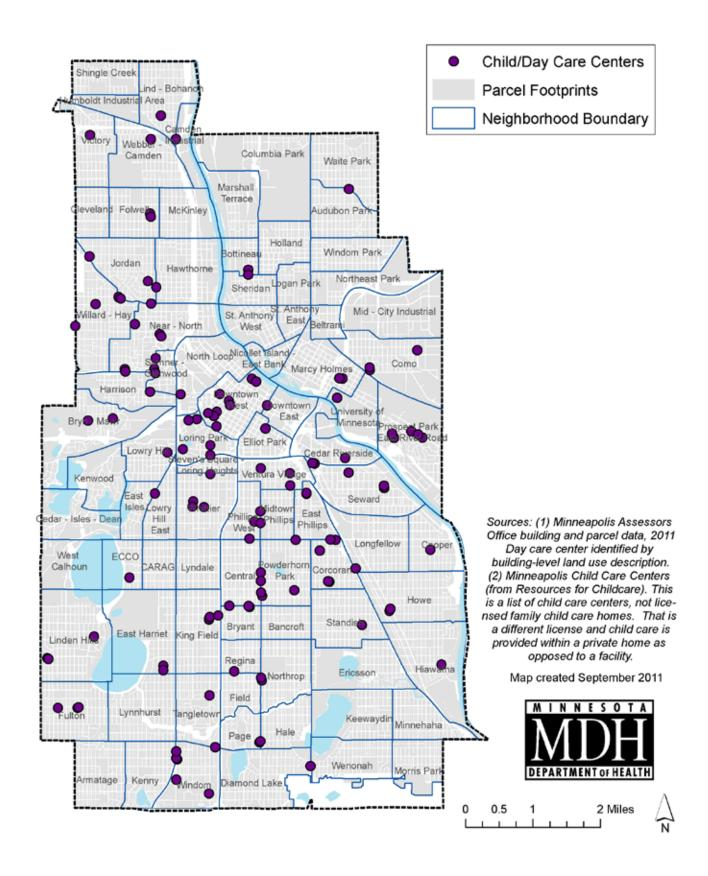


H-10 Extreme Heat Toolkit

Special Residential Facilities & Percent of Elderly People Who Live Alone in Minneapolis

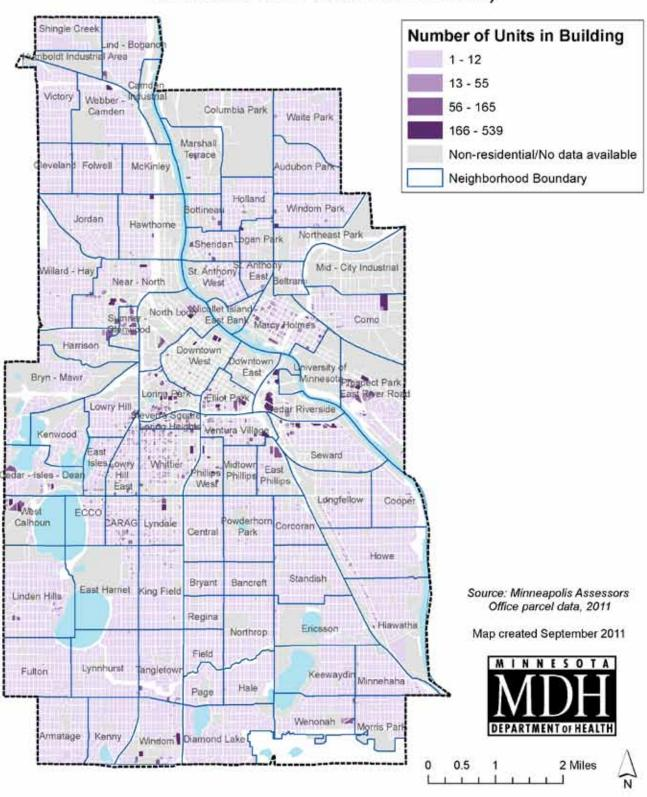


Child/Day Care Centers

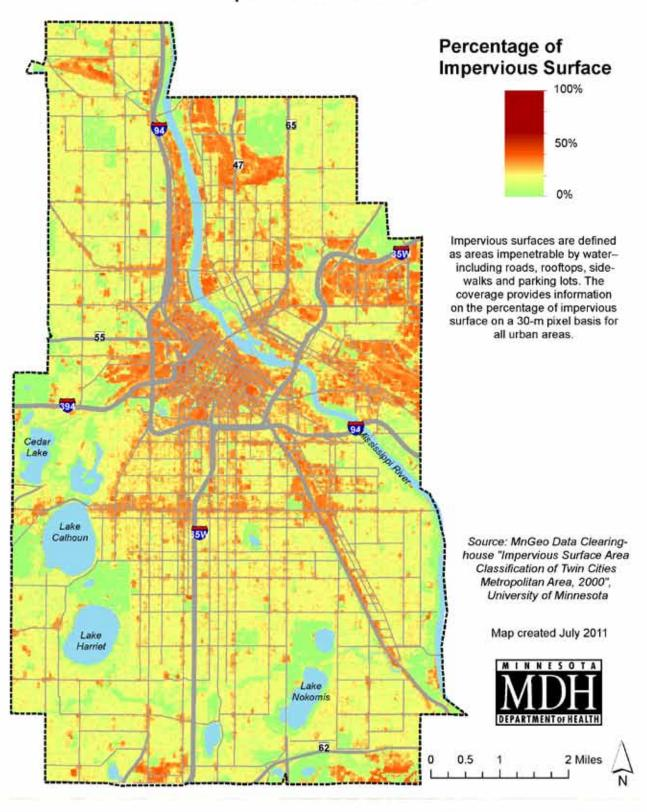


H-12 Extreme Heat Toolkit

Mutli-Unit Residential Buildings (as proxy for buildings with top-floor tenants at-risk for heat-related illnesses)



Minneapolis Land Cover Impervious Surfaces



H-14 Extreme Heat Toolkit